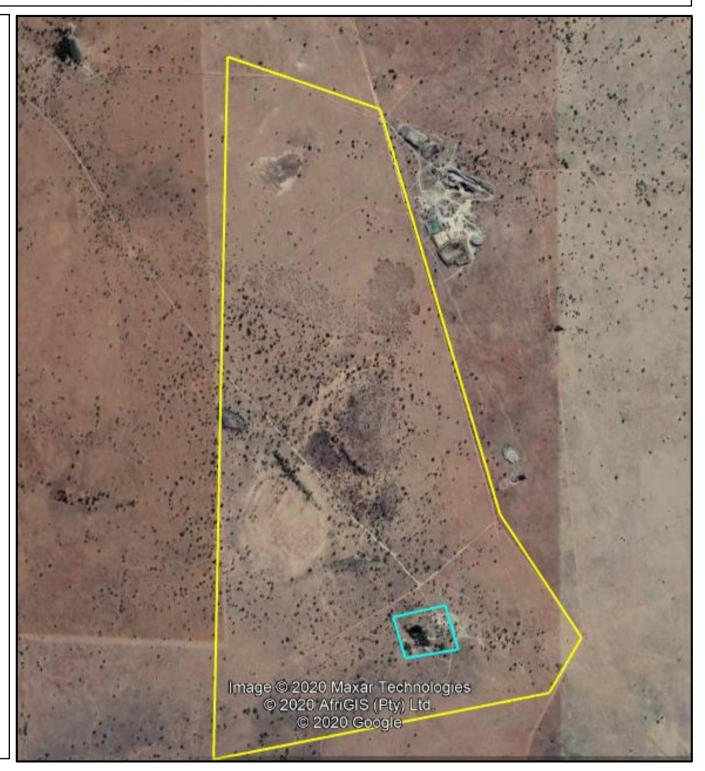
PRELIMINARY SITE PLAN

PROSPECTING ACTIVITIES ON THE REMAINING EXTENT OF THE FARM ROOIFONTEIN NO 1722 (FORMERLY KNOWN AS SPECULATIE NO 217), BOSHOF MAGISTERIAL DISTRICT, FREE STATE PROVINCE

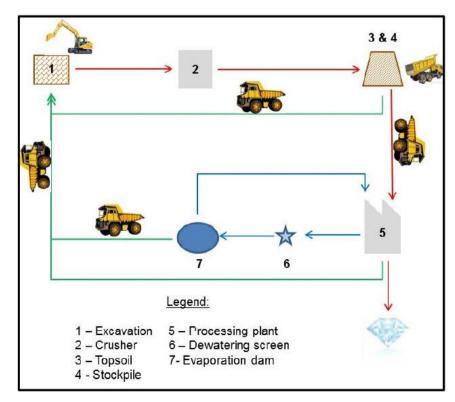
FS 30/5/1/1/2/10261 PR

NOTES:

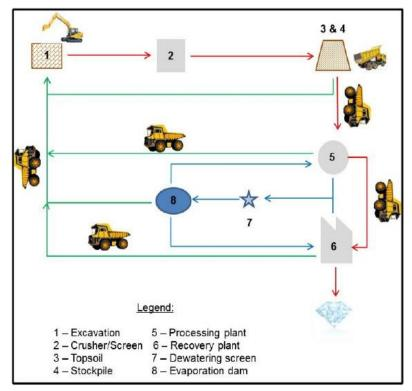
- 1. Phase 1: Geological desktop studies to establish whether or not other kimberlite bodies and/or alluvial gravel beds are present on the application area. The geological report will include recommendations and suggestions on the locality of the boreholes to be drilled during Phase 2.
- 2. Phase 2: RC/DC drilling on determined possible diamond carrying bodies.
- 3. Phase 3: Bulk sampling will follow once the results of Phases 1 & 2 were analysed and the bulk sampling locations established.
- 4. Phase 4: Drafting of detailed geological models and a -report using the prospecting results.
- 5. An updated Site Plan will be submitted to the DMRE once the position of the drill- and bulk sampling sites were determined.
- 6. Should the S102 application be approved the footprint of the bulk sampling pit/trench (within the ±5 ha extension area) must be determined in consultation with an archaeologist prior to commencement.
- 7. No prospecting may be allowed over existing infrastructure.



SCHEMATIC REPRESENTATION OF THE PROPOSED BULK SAMPLING PROCESS



SCHEMATIC REPRESENTATION OF THE BOUREVESTINIK METHODOLOGY



SCHEMATIC REPRESENTATION OF THE ROTATING PAN PLANT